

RADScout



RUGGEDIZED RADIATION
MONITOR



RADScout is a ruggedized field and mobile spectrometry surveillance RadioIsotope IDentification Device (RIID) primarily designed for gamma radiation detection and monitoring in a variety of environments. It can be deployed in a portable or backpack configuration and optionally fixed to an Unmanned Aerial Vehicle (UAV) or Remote Operated Vehicle (ROV) An external Global Positioning System (GPS) is included.

The RADScout records full spectra as well as real-time dose and provides selected identified radionuclide concentration calculations from spectra.

BENEFITS

- Quick deployment system stabilization within 2-3 minutes of cold start up
- User-friendly interface and data acquisition system is Android™ mobile device or MS-Windows™ based (user choice)
- Auto-calibrated using our multi-peaks algorithm by statistical presence of photo peaks from Naturally Occurring Radioactive Materials (NORM) in background – no radioactive sources are required.
- Real-time positioning GPS allows the operator to follow a survey grid or waypoints on a map

KEY FIGURES

Designed to...

42.53 Compliance

Designed to survive a...

Height Drop Test

Designed to ...

D54_{Compliance}

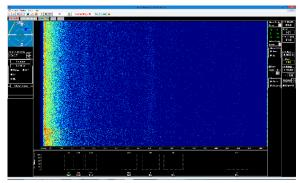
PRODUCT DESCRIPTION

The RADScout is designed for portable and backpack spectrometry surveillance and can be also used in slow speed mobile applications. The standard RADScout detection module is equipped with a 3"x3" Nal(Tl) detector (with the option to substitute other kinds of detectors like LaBr or optionally add neutron detectors). The spectrometer auto-calibrates and stabilised on natural gamma peaks in real-time (within 2-3 minutes). Acquired data is automatically synchronized with GPS time and location.

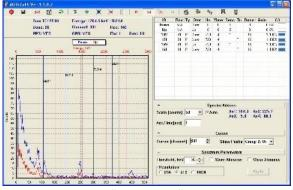
The user interface / data acquisition system is the "RADaqLite" Android™ application for a compatible mobile device or "RADaq" MS-Windows™ based application for a PC (both typically user supplied).

It also comes with "MAPConvert" survey preparation and postmission visualization software, the "AGRSCalib" calibration and setup software as well as the "DATAView" data quality control visualization and GIS export software tool.

The system provides the user with sufficient information about ambient radioactivity level in real-time, as well as RIID, and data transmission capabilities. System enables synchronised multimedia data comments as a photo, video or text.



"RADaq" for Window™

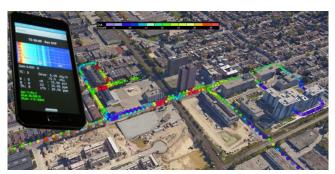


"AGRSCalib"

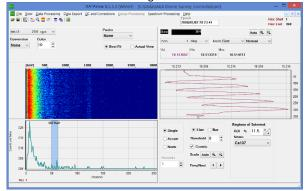




- Third party trademarks are the property of their respective owners
- All specifications subject to change without notice



"RADaqLite" on Android™-based smart phone with "cookie-crumb" image from "MAPConvert"



"DATAview"

RADScout

RUGGEDIZED RADIATION MONITOR

PRODUCT SPECIFICATIONS

RADScout:	
Category /	Specification
Technologies	Specification
Detection Usage	· Gamma RIID and Gamma Dose Rate measurement using a 0.347 L (3"x3"), NaI(TI) detector
and Capability	Radio Nuclide Identification (RIID) for NORM, Industrial, Threat and Medical Nuclides
Design Standards	Designed to ANSI N42.53 (including surviving a 1m (39") Height Drop Test) and IEC/EN IP54 environmental standards
General Technical	 System stabilization: Cold Startup – typically less than ~2-3 minutes MCA Resolution: 256-2048 channels (user selectable out of 8196 DSP/FPGA technology channels available) Energy Detection Range: 20 keV - 3 MeV Data handling: Individual detector processing and calibration Differential nonlinearity: <0.1% Integral nonlinearity: <0.01% Gain stabilization: Automatic - Real time stabilization (1 s) Dynamic throughput: Up to 250,000 cps per detector Dead Time: Virtually zero, achieved with digital pulse processing Baseline Restoration: Digital (IPBR) Individual Pulse Baseline Restoration. The baseline is established for each individual pulse for maximum pulse height accuracy Pulse shaping: Digital Pulse Shaping Pile up Rejection: Digital (<40 ns) Sampling rate: Dynamic mode: 1 s; or Accumulation mode: selectable time Calibration: Automatic using natural background radiation, multi-peaks algorithm by statistic presence. No radioactive sources required.
Software and System	 Real time data acquisition Data processing: Data complies with NASVD processing requirements. Fully linearized output, the Poisson Distribution is unaffected. Wireless Data Logger ready – use an Android™ based smart phone (typically not included) or a Windows™-based PC device (typically not included) Both RADaqLite″ for Android™ and "RADaq″ for Windows™ real time data acquisition client software included "AGRSCalib″ Windows™-based calibration and setup software included "DATAview″ Windows™-based data quality control visualization and GIS export software included "MAPConvert" Windows™-based survey preparation and post-mission visualization software included Control: High level of self-diagnostics "RADReplay" Windows™-based batch-oriented tool to allow the user to replay native binary and N42.42 spectrum files is also available.
Communications / Data Output	 Export to ASCII (CSV), GIS, XML, or ANSI N42.42 formats Bluetooth: Bluetooth 4.1 Classic, Bluetooth Low Energy WiFi USB 2.0 (Drive Only)

PRODUCT SPECIFICATIONS

RADScout:

NADSCOUL.	
Category / Technologies	Specification
Global Positioning	· Includes external GPS receiver (Garmin GPS18x LVC 5m or similar)
System (GPS)	· Can substitute customer-owned compatible GPS
Shipping /	Pelican™/Storm™ Model IM2750 or similar case included (CERTIFICATIONS: MIL-STD-810F /
Protective Case	ATA 300 / FED-STD-101C)
Physical	Weight: 8 kg (~18 lbs) (no case), 17 kg (~38 lbs) (within Pelican™ case)
	· Dimensions (L X W X H):
	o No Pelican™ Case: 40.5 x 23.2 x 14.3 cm (15.93" x 9.125" x 5.625")
	o With Pelican™ Case: 62.5 x 50 x 36.6 cm (24.60" x 19.70" x 14.40")
Environmental	· Operating Temperature: -20 °C to +50 °C (-4 °F to +122 °F)
Power and Related	· Power: Internal LI-Ion battery ~24 hours typical run time
Accessories	· 12 VDC Car Adaptor included

OPTIONS

RADScout-N1:

- · Adds one (1) Ultra-compact High Sensitivity High Efficiency Thermal Neutron Detector to inside of a standard RADScout.
- Designed to alarm on ²⁵²Cf source per ANSI N42.53 that has an emission rate of ~20000 X 6 neutrons/s
- · Operating Temperature of -10°C to 40 °C (14 °F to +104 °F)
- Each Neutron Detector has excellent gamma rejection, and is equivalent to 100 mm x 13 mm Ø ³He at 4 atmospheres
- The Neutron Detector utilizes a state-of-the-art Silicon photomultiplier (SiPM) photo-sensor array and has a Thermal Neutron Sensitivity of >50% with a maximum throughput of 10,000 cps

RADScout-N3:

- Adds three (3) Ultra-compact High Sensitivity High Efficiency Thermal Neutron Detectors to inside of a standard RADScout.
- Designed to alarm on ²⁵²Cf source per ANSI N42.53 that has an emission rate of ~20000 X 2 neutrons/s

RADScout-UAV:

- Adds UAV/Drone capabilities to RADScout:
- · Laser Altimeter
- Maximum Altitude:120 m (393 ft.)
- Mounting hardware and Instructions / Drawings (contact factory for specifics).

RADScout-N6:

- Adds six (6) Ultra-compact High Sensitivity High Efficiency Thermal Neutron Detectors to inside of a larger RADScout case (contact factory for dimensions).
- Adds 660 g (23.4 oz) to weight of larger RADScout (contact factory for weight increase information)
- Designed to alarm on ²⁵²Cf source per ANSI N42.53 that has an emission rate of ~20000 neutrons/s

RADScout-RF

- Adds Long Distance RF remote control real-time datalogger to RADScout
- Ranges: 100 m (328 ft.) indoor, 5 km (3.1 miles) outdoor

PRODUCT APPLICATIONS

- Homeland Security Surveys
- Remediation, Assessment and/or Characterization Surveys of existing or decommissioned or shutdown state nuclear sites
- Geophysical Surveys

RADScout-Lite:

· Non-ruggedized case versions

RADScout-ROV:

- Adds ROV capabilities to RADScout:
- Mounting hardware and Instructions / Drawings (contact factory for specifics).